







#### **CONTENTS**

Public Education & Outreach	2
Public Involvement and Participation	4
Illicit Discharge Detection & Elimination	8
Construction & Post-Construction Stormwater Management	10
Pollution Prevention & Good Housekeeping	16
TMDL Action Plans	18

# BEING THE CHANGE



James Madison University - Harrisonburg, VA

Permit Number: VAR040112

Reporting Period: July 1, 2019 thru June 30, 2020

#### **CERTIFICATION STATEMENT**

I certify under penalty of law that this document and all attachments were prepared under my direction or supervision in accordance with a system designed to assure qualified personnel properly gather and evaluate the information submitted. Based on my inquiry of the person or persons who manage the system, or those persons directly responsible for gathering the information, the information submitted is, to the best of my knowledge and belief, true, accurate, and complete. I am aware that there are significant penalties for submitting false information, including the possibility of fine and imprisonment for knowing violations.

I further certify that after an evaluation of the program plan, and associated MCM's, the plan has been determined to be effective and no plan changes are necessary.

Signature:

Printed Name:

**Dale Chestnut** 

Title:

Stormwater Coordinator

August 4, 2020 Date:

#### PUBLIC EDUCATION & OUTREACH



In order to best identify the most efficient use of resources to distribute information related to stormwater impacts to the public, three main issues have been identified as; public awareness of pollution prevention and reporting of water quality issues, litter prevention at outdoor athletic events, and pollution prevention related to facilities management operations. These three issues have been selected as they target audiences that are most likely to have significant impacts on stormwater quality within the University.

Possible strategies of increasing public knowledge include; printed materials (newspaper advertisements, brochures, flyers, etc.), signage, websites, social media, training (seminars, presentations, guidance booklets), and other activities deemed appropriate. As with most targeted audiences, there will be some overlap in promotion.

Several strategies listed above are ongoing and always available such as JMU's website, signage and storm drain marking. Typically, advertisements and posters are promoted during the first semester of each school year, and speaking arrangements and curriculum materials are provided as requested or scheduled throughout the year.

## PUBLIC AWARENESS OF POLLUTION PREVENTION AND REPORTING OF WATER QUALITY ISSUES

Illicit discharges to the MS4 can be acutely harmful to aquatic life, and pose a risk to health and safety on campus. These factors make it a critical issue of which the entire university community should be aware. The focus of this high priority issue is recognizing and reporting illicit discharges (water quality issues). While minimum control measure 3 requires JMU to "promote, publicize, and facilitate public reporting of illicit discharges into or from" the MS4, the general public doesn't necessarily know how to identify or prevent such, or why. To maximize outreach effectiveness, this issue will combine education on general awareness with outreach on reporting water quality issues on campus.

Stormwater literacy and illicit discharges are general awareness issues, and thus affect everyone on campus. An illicit discharge could be noticed by anyone, at any time, necessitating broad outreach to the campus community. The target audiences for these issues include the faculty (1,400), staff (2,600), and students (21,800). Faculty and staff are considered long-term members of the university community, and as such, will receive outreach on this topic cumulatively over the years. Students are short-term members of the campus community, but will carry these lessons with them when they move on. Together these groups are the eyes and ears of the stormwater management staff, and play a critical role in addressing illicit discharges on campus. In general, bulletins or ads will be placed in the Breeze along with posting on bulletin boards such as at campus libraries during the first semester of each school year. Also speaking engagements will be provided as requested to classes. (See Activity/Strategies for Outreach & Speaking Engagements table on page 5.)

# POLLUTION PREVENTION RELATED TO FACILITIES MANAGEMENT OPERATIONS

JMU manages a wide variety of land and infrastructure that allows each student to be well prepared in the educational process. These facilities require operation and maintenance using materials and methods that can pose a risk to water quality. Examples include housekeeping, fueling stations, solid waste facilities, energy generation, landscaping, and snow removal. These operations are likely the biggest threat to water quality on campus, qualifying them as a high priority issue on which to focus outreach activities. Risks to water quality will be minimized by performing outreach on basic watershed and stormwater literacy, laws and regulations, and appropriate management techniques to minimize stormwater pollution.


As a nontraditional MS4, one segment of JMU's public is its staff (2,600 total people). Facilities management (FM) staff (650 people) is the segment of the staff that is most likely to have an effect on water quality, as it is responsible for the operations described above. FM staff is the target audience for this high priority issue. Policies are kept up to date and employee refresher training will be provided bi-annually, typically in the fall, through disseminating training material through email and management. Also, an overview of programs and policies will be provided to new FM employees during orientation which takes place monthly, as needed. (See Training Plan on page 17.)

#### LITTER PREVENTION AT OUTDOOR ATHLETIC EVENTS

JMU welcomes a large number of visitors, in addition to faculty, staff, and students to events that take place on campus. While JMU hosts other outdoor events, there are none that are as numerous and regularly scheduled as athletic events. Athletic events are more prone to create litter than normal campus activities and events, as attendees often participate in tailgating and other activities, involving eating, drinking, and vending in outdoor areas for extended periods of time, and the use of disposable items is the norm. Various promotional debris related to these events can also be left behind at the facilities, in the parking lots, and on the roads. Thus, targeting outdoor athletic events maximizes the opportunity to reduce litter on campus.

By rain and wind, litter can end up in drainage ways, storm sewers, stormwater controls, and ultimately Sibert Creek and Blacks Run. While JMU's Landscaping Department is tasked with cleaning up the debris created by athletic events, there is the opportunity to reduce litter before it is created. Preventing litter from entering stormwater infrastructure is a priority.

JMU focuses on football game attendees. Football games account for approximately 94% of outdoor athletic event activity, accounting for the audience that is most likely to create the largest amount of litter, and providing the best potential for litter prevention outreach. The population size of the target audience is approximately 22,000 people per game. All other outdoor athletic events combined attract only approximately 300 people per event. This includes several other sports team schedules such as track, soccer, lacrosse, baseball, softball, field hockey and tennis. The Athletics Department makes at least two public service announcements at each outdoor sporting event to promote pollution prevention requesting spectators to be responsible and discard all wastes in the trash and recycling receptacles located throughout the sports facility. With approximately 130,000 spectators at about 90 events, these targeted announcements were estimated to have reached more than 90% of the target audience.



#### PUBLIC EDUCATION & OUTREACH and PUBLIC INVOLVEMENT & PARTICIPATION

#### **ENVIRONMENTAL COURSES**

Twenty-five students enrolled in the GEOG 427 Water Resources in Fall 2019 taught by Professor Mary Kimsey. Stormwater management was a major topic in the course, one that was introduced by Dale Chestnut in a lecture in the classroom early in the semester. In the week following that lecture, students mapped an area of Harrisonburg that drains into a storm pipe on South Dogwood Drive. As part of this field activity, they discussed the impacts that the runoff from the various surfaces in the area would have on Blacks Run and, eventually, the Chesapeake Bay. For their semester project, each student selected a site on a body of water in the local area. Using water quality test kits that they purchased, they monitored the water quality of the site over the last two months of the semester. The results of the testing were written up in a term paper.

Seven sections of ISAT 112 (Issues in Environmental Science and Technology) was taught through the year for 159 students by Professors Jared Stoltzfus, Steve Frysinger, Tom Benzing, and Wayne Teel. Students performed water quality sampling of on-campus waterbodies including the Arboretum Pond, ISAT Retention Ponds, Siebert Creek, and Newman Lake. Parameters measured include phosphorus, nitrate, pH, dissolved oxygen, hardness, conductivity, and turbidity.

Two sections of ISAT 321 (Fundamentals of Environmental Science and Technology II) were offered in the spring by Associate Professor Robert Brent with a total of 48 students. This class specifically covers stormwater impacts and best management practices designed to reduce those impacts. Particular attention is given to stormwater best management practices installed on JMU's campus.

#### **EDUCATIONAL SIGNAGE**

Educational signage along with storm drain marking is conducted to assist in educating the public on the purpose of stormwater best management practices and to inform that what goes in a storm drain eventually makes its way to our local waterways.

As part of new construction on campus, a total of 16 new storm drain markers were installed. Ten at the Grace Street Extension project, four at the College of Business and two at East Campus Housing.

Educational Signage	Location(s)		
Aquatic Bench	Newman Lake		
Bio-retention	Sibert Creek		
Conservation Landscaping	Hillside		
Green Roof	Madison Union		
Natural Channel Design	A mb a water was		
Stream Restoration	Arboretum		
Riparian Buffer	Various locations along Sibert		
Mparian Barrer	Creek and East Campus Creek.		
Watersheds & Stormwater	Arboretum		
Management	Arboretum		
Wetlands & Floodplain	Arboretum		
Connections	Aiboretuiii		

A variety of other classes are offered at the University that cover issues related to the impact of urban stormwater runoff on the environment which will increase the overall awareness among students at the University.

Environment Related Courses/Programs	
Biology	
Chemistry	
Earth Science	
Engineering	
Geographic Science	
Geology	
Integrated Science &	
Technology	





#### **PUBLIC INVOLVEMENT & PARTICIPATION**

#### STORMWATER MANAGEMENT WEBSITE

Through the FM Engineering and Constructions stormwater website, which can be found at www.jmu.edu/stormwater, documents are available for access such as this MS4 Plan, TMDL Action Plans, stormwater related policies and procedures, and other relevant information. An email and phone number is listed in order for the public to report potential illicit discharges, improper disposal or spills to the MS4, complaints regarding land disturbing activities, or other potential stormwater pollution concerns. The same contact information can also be used to provide input on the University's MS4 program plan. No public input was received in regards to the MS4 program.

### www.jmu.edu/stormwater

Page Description	Pageviews
Stormwater Main Page	544
IDDE Information	37
MS4 Information	101
Site Plan Review	129
FAQ	34
Total	845



#### **ENVIRONMENTAL GROUPS AND COMMITTEES**

Faculty and staff participate with local organizations and environmental advisory committees such as Soil & Water Conservation Districts, stormwater advisory committees, environmental performance standards advisory committees, Friends of the Shenandoah River, and the Shenandoah Valley Pure Water Forum. JMU also maintains membership in environmental organizations such as the Virginia Municipal Stormwater Association (VAMSA) and the Central Shenandoah Stormwater Network in order to network with other municipalities, engineers and regulatory agencies.

Organization or Committee name	Web Link
Central Shenandoah Stormwater Network	cleanstream.org
City of Harrisonburg Environmental Performance Standards Advisory Committee	harrisonburgva.gov/epsac
City of Harrisonburg Stormwater Advisory Committee	harrisonburgva.gov/swac
Friends of the Shenandoah River	fosr.org
Shenandoah Valley Pure Water Forum	purewaterforum.org
Shenandoah Valley Soil & Water Conservation District	svswcd.org
Chesapeake Bay Committee	
Education & Awards Committee	
Urban Committee	
Virginia Municipal Stormwater Association (VAMSA)	vamsa.org

#### STUDENT WATER QUALITY TESTING

Two sections of ISAT 320 (Fundamentals of Environmental Science and Technology I) were offered in the fall with a total of 48 students. This course included a 6-week water project that incorporated surveys of water quality, fish and macroinvertebrate communities, and physical habitat within the North River watershed. Students performed water quality sampling of tributaries within the North River watershed, including Blacks Run. Parameters measured include specific conductivity, pH, dissolved oxygen, nitrogen, phosphorus, and fecal coliform / e. coli counts. In addition, students performed biological and physical habitat assessments of macro-invertebrates and fish communities. This class increases the awareness of local water quality issues within the student body, and any concerns observed during testing can be reported to Facilities Management for follow-up.


This water testing is not for monitoring of stormwater discharges or control measures, but for educational purposes of basic water quality and is to be considered as a "citizen monitoring group".

#### **STREAM CLEAN-UP EVENTS**

Newman Lake has a watershed of approximately 4 square miles and is fed by Siberts Creek, a tributary of Blacks Run. As part of JMU's efforts to keep the campus clean, JMU staff from the FM Environmental Services Department regularly pick up trash and debris within the heart of campus and also along the streams and lake.

There was approximately 5,200 total hours dedicated to ground litter cleanup during this reporting period, with four part-time employees working during the schools regular sessions at a combined 116 hours per week, and approximately 60 hours per week during the summer months. From just Newman Lake and tributaries, approximately 1600 pounds of floatable debris was removed from waterways.

In addition to the constant efforts on campus, JMU staff and students typically participate in Earth Day and provide a large group of volunteers to assist the City of Harrisonburg with efforts for the annual Blacks Run Clean-Up Day. Due to COVID-19, this event which is typically held in April, was cancelled and plans are to possibly reschedule in the Fall.



#### ILLICIT DISCHARGE DETECTION & ELIMINATION (IDDE)

#### MS4 MAP

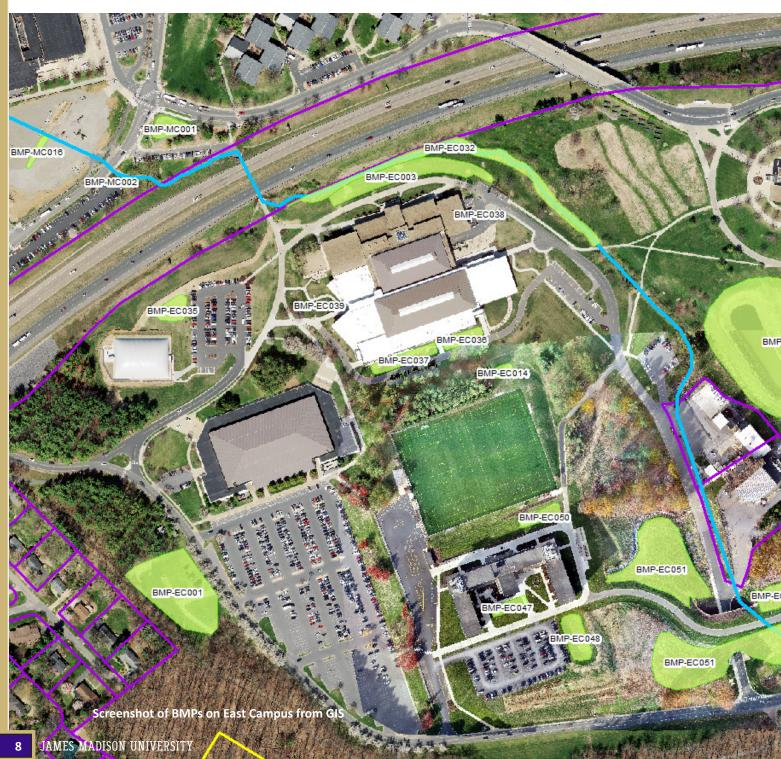
JMU maintains a GIS map with a corresponding database that contains the locations and attributes of the storm sewer system, structural best management practices, and MS4 outfalls that the university is responsible for within their municipal jurisdiction. The MS4 map and corresponding database have been updated to reflect any changes to the MS4 occurring on or before June 30 of the reporting year.

One new MS4 outfall was installed this reporting year as part of the Land Bridge project. This new outfall (ID# EC-4049) has a drainage area of 3.20 acres.

#### **NOTIFICATION OF INTERCONNECTIONS WITH ADJACENT MS4'S**

James Madison University's MS4 system interconnects with the City of Harrisonburg, Rockingham County, and the Virginia Department of Transportation (VDOT). Both Harrisonburg and VDOT are MS4's and have previously been notified and are aware that our systems interconnection. JMU will continue to notify adjacent MS4's of any new interconnections established or discovered.

No new interconnections were made with adjacent MS4s, and no notifications were received from adjacent MS4s.



#### **IDDE POLICY & PROCEDURES**

The University has implemented a campus wide IDDE policy in order to establish methods for controlling the introduction of pollutants into the MS4. The policy includes procedures for field screening, notification of spills and illicit discharges, tracking, enforcement and training with the goal of eliminating unauthorized discharges.

A total of 113 inspections were conducted on the 112 outfalls within JMU's jurisdiction. No illicit discharges were noticed during the annual outfall inspections. Approximately \$1,384 was spent for inspections, maintenance and repairs related to stormwater outfalls.

JMU operates a HAZWOPER team with 12 members certified in spill response. While they responded to 2 spills, no spills discharged to adjacent waterways or the MS4. No illicit discharges were reported through the Stormwater Hotline. JMU's Spill Prevention, Control and Countermeasure Plan (SPCC) was last updated in April of 2019.



#### CONSTRUCTION & POST-CONSTRUCTION STORMWATER MANAGEMENT

#### STANDARDS & SPECIFICATIONS.

JMU initially received approval from the Department of Conservation and Recreation (DCR) to operate its own erosion and sediment control (ESC) program under a set of annual standards and specifications on July 6, 2009. While the responsibility of the stormwater program has been transferred from the DCR to the Department of Environmental Quality (DEQ), JMU continues to maintain approved standards and specifications as requested by the Department. Responding to amendments to regulations, stormwater management (SWM) was introduced into the standards and JMU received combined approval from DEQ for Standards and Specifications for ESC and SWM on May 28, 2014. This document continues to be updated as needed and the most recent approval of combined ESC and SWM was received from DEQ on March 12, 2020.

These Standards layout the framework for the administration and implementation of projects within the university concerning erosion and sediment control, and stormwater management. Certification requirements are listed for appropriate personnel along with the structure for plan review and approvals, construction inspections, variances and exceptions and long-term maintenance.

#### LAND DISTURBING ACTIVITIES POLICY.

JMU is responsible for ensuring all regulated land disturbing activities have adequate documentation before construction activity begins and that construction activities follow approved plans, JMU's Standards and Specifications for ESC and SWM, and regulatory requirements. The purpose of this policy is to layout the procedures for regulatory compliance concerning all regulated land-disturbing activities at the University.

The policy includes definitions of relevant terms, the individuals responsible for implementation of the policy, and procedures for both non-regulated and regulated activities. The land disturbing activities policy was originally approved in July 2009, and is re-evaluated on an annual basis.

#### REPORTING PERIOD SUMMARY

The project table below shows the active construction projects throughout the reporting period along with the VSMP permit number, if applicable, and the disturbed acreage associated with the project. These projects were conducted in accordance with the current department approved standards and specifications for erosion and sediment control.

A total of 421 construction site inspections were conducted over the reporting period on 13 projects. Alleged deficiencies observed onsite were noted in inspection reports and were addressed in an acceptable manor and time frame, thus requiring no further methods of enforcement. A total of 22 corrective actions were issued, and an additional 9 notifications of violations were issued for projects not resolving non-compliance issues in the requested time frame. Copies of inspection reports are kept on file and are available upon request.

Active Projects	VSMP Permit	Disturbed Acreage
Chesapeake Avenue Parking Deck	VAR10K360	2.42
College of Business	VAR10K975	3.70
Convocation Center & Parking Deck	VAR10K974	19.94
East Campus Housing	VAR10K553	11.75
Farm Hooke House Renovations	VAR10M510	1.36
Grace Street Extension	VAR10M137	4.41
Justice Studies Renovations	N/A	0.36
JMAC6 Office Building	VAR10M625	1.45
Land Bridge	VAR10L222	6.47
Phillips Dining Hall	VAR10L444	1.33
Retail Dining Demolition	N/A	0.44
South Main Spoils Site	VAR108454	6.20
Wilson Hall Renovation	N/A	0.82
Total Acreage		60.65

Plans Approved	Date Approved	Disturbed Acreage
Food Compactor Relocation Project	9/2/19	2.17
Justice Studies Renovations	7/16/19	0.36





#### **CONSTRUCTION & POST-CONSTRUCTION STORMWATER MANAGEMENT**

#### STORMWATER MANAGEMENT FACILITIES POLICY

JMU is required to operate a Virginia Stormwater Management Program (VSMP) as part of permit and legislative requirements. Structural stormwater best management practices (BMP's) are sometimes required to be installed for the mitigation of construction projects or for pollution reduction credits related to watershed clean-up efforts such as the Chesapeake Bay Total Maximum Daily Load (TMDL). These BMP's must remain in place as designed and be maintained in perpetuity to function as intended.

The purpose of the policy is to establish procedures for the design, installation, acceptance, inspections, and maintenance of stormwater facilities installed on campus. The stormwater management facilities policy was originally approved in 2009 and is re-evaluated on an annual basis.

New construction has accounted for 8 new structural stormwater Best Management Practice (BMP) facilities on campus bringing the total number of stormwater BMP's at JMU to 102. These new BMPs, shown in the table on the next page, have been added to JMU's BMP database to ensure annual inspections and required maintenance. All new BMP's were installed as part of a project under a Construction General Permit and have been, or will be, provided to the DEQ as part of the projects permit Notice of Termination.

A total of 125 inspections were performed on the structural BMP's. All maintenance work completed on the structural BMP's was considered to be typical maintenance items. Approximately \$27,882 was expended for inspections, maintenance and repairs of stormwater management facilities.





			ıs					

ВМР Туре	нис	Impaired Water	Acres Treated	Description	JMU BMP ID	VSMP Permit
Part B: Bioretention 1	PS22	Blacks Run	0.61	College of Business Bioretention	MC019	VAR10K975
Part B: Other	PS22	Blacks Run	2.39	College of Business Stormfilter	MC018	VAR10K975
Part B: Other	PS22	Blacks Run	2.39	College of Business Underground Detention	MC017	VAR10K975
Part B: Manufactured	PS22	Blacks Run	16.27	Grace Street Extension Hydrodynamic Separator	BC036	VAR10M137
Part C: Bioretention Filter	PS22	Blacks Run	1.58	Jennings Hall Bioretention	EC050	VAR10K553
Part C: Detention	PS22	Blacks Run	1.74	Jennings Hall Detention Basin	EC048	VAR10K553
Part C: Manufactured	PS22	Blacks Run	1.47	Jennings Hall Stormfilter	EC049	VAR10K553
Part C: Detention	PS22	Blacks Run	1.47	Jennings Hall Underground Detention	EC047	VAR10K553

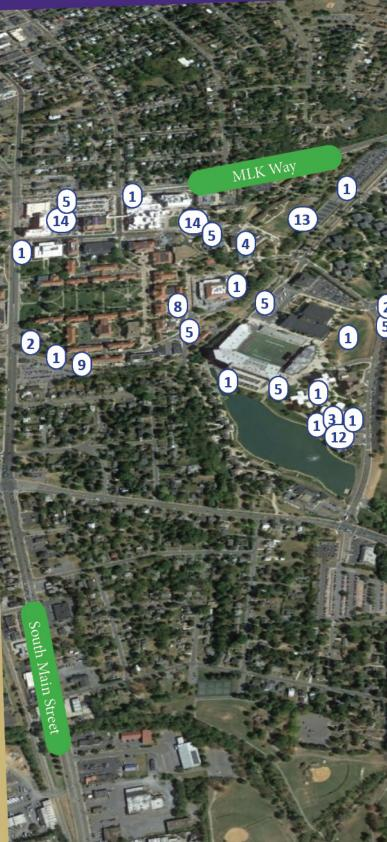


# Stormwater

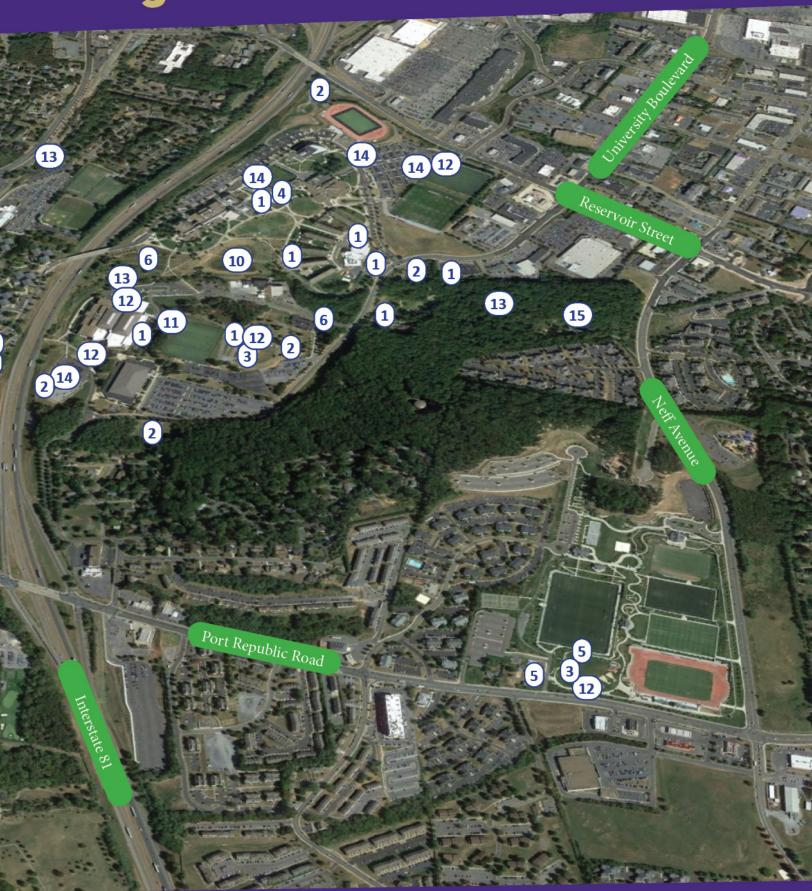


### Stormwater Management BMP Type

- 1 Bio-retention Filter (Rain Garden)
- 2 Detention Pond / Dry Pond
- 3 Detention (Underground)
- 4 Green Roof
- 5 Hydrodynamic Separator
- 6 Land Use Change / Conservation Landscaping
- 7 Oil/Water Separator
- 8 Permeable Pavement
- 9 Rainwater Harvesting
- 10 Retention Pond / Wet Pond
- 11 Sand Filter
- 12 Stormfilter
- 13 Stream Restoration
- 14 Tree in a Box (Filterra)
- 15 Wetlands



# Management BMP Map



#### POLLUTION PREVENTION & GOOD HOUSEKEEPING



#### NMP & IPM

The University currently implements several Nutrient Management Plans that cover the lawn and landscaped areas of the University that receives nutrient applications. The plans outline the rates and frequencies that nutrients may be applied, and covers best management practices to follow regarding the application of these nutrients. By following this Plan, it can be ensured that nutrients are applied in a manner that will minimize their impact on stormwater quality. JMU has 15 Certified Fertilizer Applicators, 7 Commercial Pesticide Applicators, and 39 Registered Technicians. There were no modifications to existing NMP's, and no new plans have been developed. Following is a list of NMP's active at the University:

Plan Name	Acreage	Start Date	Expiration Date
Main Campus	224.48	May 20, 2018	May 20, 2021
Forest Hills Off Campus Properties	6.95	December 5, 2018	December 5, 2021
Total	231.43		

The University also has an Integrated Pest Management (IPM) program which seeks to control pests with a minimal use of pesticide while maximizing effectiveness and cost efficiency. The application of all fertilizers and pesticides will be conducted in accordance with the Virginia Department of Agriculture and Consumer Services (VDACS) rules and regulations for agricultural chemical operations and only properly trained and/or certified employees or contractors will apply fertilizer or pesticides on campus.

#### **DAILY OPERATIONAL PROCEDURES**

As a MS4 permittee, JMU is responsible for preventing, or minimizing to the maximum extent practicable, any discharges to the storm sewer system, or waterways, that is not entirely composed of stormwater run-off. A "Daily Operational Procedures for Stormwater Control Best Management Practices" policy was created in 2015 to implement written procedures for activities such as road, street, and parking lot maintenance; equipment maintenance; and the application, storage, transport, and disposal of pesticides, herbicides, and fertilizers. The policy and procedures are re-evaluated on an annual basis, and no modifications were made for this reporting period.

These procedures are utilized as part of FM employee training and is an effective way to ensure that employees are aware of proper procedures associated with typical operations and the possible impacts on local waterways.

#### SWPPP'S for HIGH-PRIORITY FACILITIES

Several facilities at JMU meet the criteria listed in the general permit as high-priority facilities and are considered to have a high potential for discharging pollutants. These facilities are required to maintain and implement a stormwater pollution prevention plan (SWPPP) to provide a summary description of the facility and activities, description of potential pollutants and sources, procedures for reducing and preventing pollutant discharges and procedures for inspections and maintenance. There were no modifications needed for existing SWPPP locations, and no new facilities were brought on-line requiring SWPPP development. Following is a list of facilities that have been identified as high-priority facilities with a high potential for discharging pollutants:

Facility	Type of Facility
Arboretum Storage Yard	Materials storage.
Memorial Hall Maintenance Shop	Maintenance shop.
R2 Lot Storage Yard	Materials and salt storage.
South Main Street Facilities: HVAC	Maintenance shop.
South Main Street Facilities: Recycling	Recycling.
South Main Street Facilities: Salt & Other Material Storage	Materials and salt storage.
South Main Street Facilities: Transportation	Vehicle storage and maintenance.
South Main Street Maintenance Facility by K Lot	Materials and mulch storage.
University Park Maintenance Shop	Maintenance shop.
University Services Building & Annex	Equipment, vehicle and materials storage, and maintenance facilities.

#### **TRAINING PLAN**

A "Stormwater Pollution Prevention/IDDE" presentation and guidebook has been developed for use with Facilities Management employee training. During new employee orientation for FM personnel, a presentation is given introducing them to basic stormwater information, pollution prevention, good housekeeping measures, related policies and procedures, and how to recognize and report illicit discharges. Refresher training will be provided no less than once per 24 months through the use of a presentation, guidebook, or other similar format. New FM employee training is provided with FM orientation which typically occurs on a monthly basis.

Date	Event	Participants
July 22, 2019	FM New Employee Orientation	11
August 19, 2019	FM New Employee Orientation	4
September 16, 2019	FM New Employee Orientation	7
October 14, 2019	FM New Employee Orientation	11
November 19, 2019	FM New Employee Orientation	17
January 21, 2020	FM New Employee Orientation	11
February 17, 2020	FM New Employee Orientation	9
March 16, 2020	FM New Employee Orientation	4
March/April 2020	FM Refresher Training	628

Through new employee orientations, 74 employees received initial training about stormwater management at JMU. Bi-annual training is also provided to FM employees and was last provided in March/April 2020 to 628 employees (approx. 99% of staff).

Due to the COVID-19 pandemic, JMU was on a hiring freeze for the months of April thru June. As such, no new FM employee orientations were conducted.

# JAMES MADISON UNIVERSITY

Stormwater Management & Pollution Prevention "Refresher" Training



#### TMDL ACTION PLANS

#### CHESAPEAKE BAY TMDL

The Chesapeake Bay Total Maximum Daily Load (TMDL) was established to create implementation plans to reduce pollutants entering the Bay. The pollutants of concern were listed as phosphorus, nitrogen, and sediment, of more specifically, total suspended solids (TSS). For JMU, those pollutant reductions per year were calculated to be 78.90 lbs/yr of phosphorus, 626.82 lbs/yr of nitrogen, and approximately 33.5 tons/yr of TSS.

Stream restoration had become a popular choice for meeting the Bay goals, and that practice was chosen to be implemented throughout campus streams to meet those goals and to be an educational tool for students and the public. Nearly 3700 linear feet of stream has been restored on campus along with allowing a vegetated buffer to grow on most stream banks. In addition to stream restoration work, nearly 53,000 square feet of land has been converted from pervious (turf areas) to grass (unmanaged grass).

Pollutan	t Reduction Requ	irements
Phosphorus	Nitrogen	TSS
(lbs/yr)	(lbs/yr)	(tons/yr)
78.90	626.82	35.5

With the completion of the stream restoration and constructed wetland cells in JMU's Arboretum in March of 2016, reduction goals for the Chesapeake Bay TMDL was surpassed by the University. No new BMP's were installed this reporting period, and none are currently planned to be implemented in the near future. For the most recent action plan for the Chesapeake Bay TMDL, public comment was providing by sending a mass email alert to the JMU community allowing a month long comment period. No comments were received for the action plan. JMU's complete Chesapeake Bay TMDL Action Plan can be viewed online at jmu.edu/stormwater.

#### **BLACKS RUN TMDL**

Blacks Run is located in the City of Harrisonburg and receives run-off from the City, JMU, VDOT and Rockingham County, then eventually flows to Cooks Creek. A TMDL was developed in 2002 for Blacks Run and Cooks Creek but did not issue waste load allocations (WLA) to the jurisdictions in the watershed. A revision to the local TMDL has been completed and approved by the EPA on July 10, 2019. As such, an Action Plan will be developed and included in the requested time frame for the next MS4 General Permit period.

Currently, the existing BMP's implemented on campus such as construction site inspections, IDDE, stormwater facility maintenance, and all the projects constructed as part of the Chesapeake Bay TMDL are assisting in efforts to improve water quality in Blacks Run.

Description	Total Removal (lbs/yr)			
Description	Phosphorus	Nitrogen	TSS	
East Campus Stream Restoration	69.74	71.03	45,895.20	
East Campus Land Use Change		2.75		
Siberts Creek Stream Restoration – Segment A	27.63	29.47	18,231.23	
Siberts Creek Stream Restoration – Segment B	33.80	36.09	22,283.14	a la
Siberts Creek Stream Restoration – Segment C	47.91	47.45	31,446.04	The same
Siberts Creek Area Land Use Change		4.31		
Siberts Creek Bio-retention	1.87	13.02	1,551.38	
Arboretum Stream Restoration w/ Constructed Wetlands	161.84	630.91	54,160.00	
Total Reductions	342.79	835.03	173,566.99	W13
Required Reductions	78.90	626.82	66,904.99	-
Goals exceeded by:	263.89	208.21	106,662.00	
	70	三人。 一	行品为多时代	
	311			
	and the second s			
	in the second se			
	SIL CONTRACTOR OF THE PROPERTY			
	and the second s			

#### **AWARDS & OTHER RECOGNITION**

#### **BEE & TREE CAMPUS STATUS MAINTAINED**

In June 2018, Bee City USA and Bee Campus USA became initiatives of the Xerces Society for Invertebrate Conservation. On February 14th, 2019 JMU became the 66th college/university in the nation to become a Bee Campus USA affiliate. JMU is the second campus affiliate in Virginia following Randolph College. Bee Campus USA fosters ongoing dialogue to raise awareness of the role pollinators play in our communities and what individuals can do to provide them with healthy habitat. The Bee Campus USA program endorses a set of commitments, defined in an application, for creating sustainable habitats for pollinators, which are vital to feeding the planet.

JMU received Tree Campus USA recognition in 2017. Tree Campus USA is a national program launched in 2008 by the Arbor Day Foundation honoring colleges and universities for promoting healthy trees and engaging students and staff in the spirit of conservation. The Tree Campus USA program recognizes college and university campuses that:

- Effectively manage their campus trees.
- Develop connectivity with the community beyond campus borders to foster healthy, urban forests.
- Strive to engage their student population utilizing service learning opportunities centered on campus, and community, forestry efforts.



